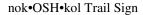
Access:

From Hwy 2 and the Idaho/Washington State line drive east .4 miles. Turn left onto LeClerc Rd South and drive 2.8 miles to Bead Lake Rd. Turn right and drive 1.1 miles. Turn left into Pioneer Park. The trail is on the south end of the park.



Points of Interest







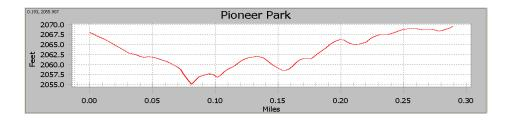
Camas Oven Interpretive Sign

History:

This was an encampment for indigenous people for a long time (thousands of years), and the camas ovens that are still there prove that. David Thompson, the first documented fir trader in Washington, probably was there and the Jesuits first tried to start a mission just east of there, but it didn't work out.

Cautions:

Be prepared for changes in weather. Surface water should be treated.

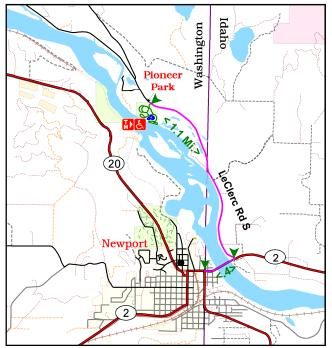


Pioneer Park Trail #321

Characteristics	Pioneer Park Trail
Elevation at Trailhead	2067 ft
Highest Point	2070 ft
Elevation Change	15 ft
Length	.3 Miles
Difficulty	Easy
Season	Year Round

Description:

On this unique trail the history of the Kalispel Tribe is presented through twelve artistic, interpretive displays. You can experience dramatic views of the Pend Oreille River from the elevated boardwalk. There is a day use fee of \$5 (2014) and a season pass fee of \$40 (2014).





Emergency phone number: 911

For more information:

Newport Ranger District (509) 447-7300

Pioneer Park Trail #321

